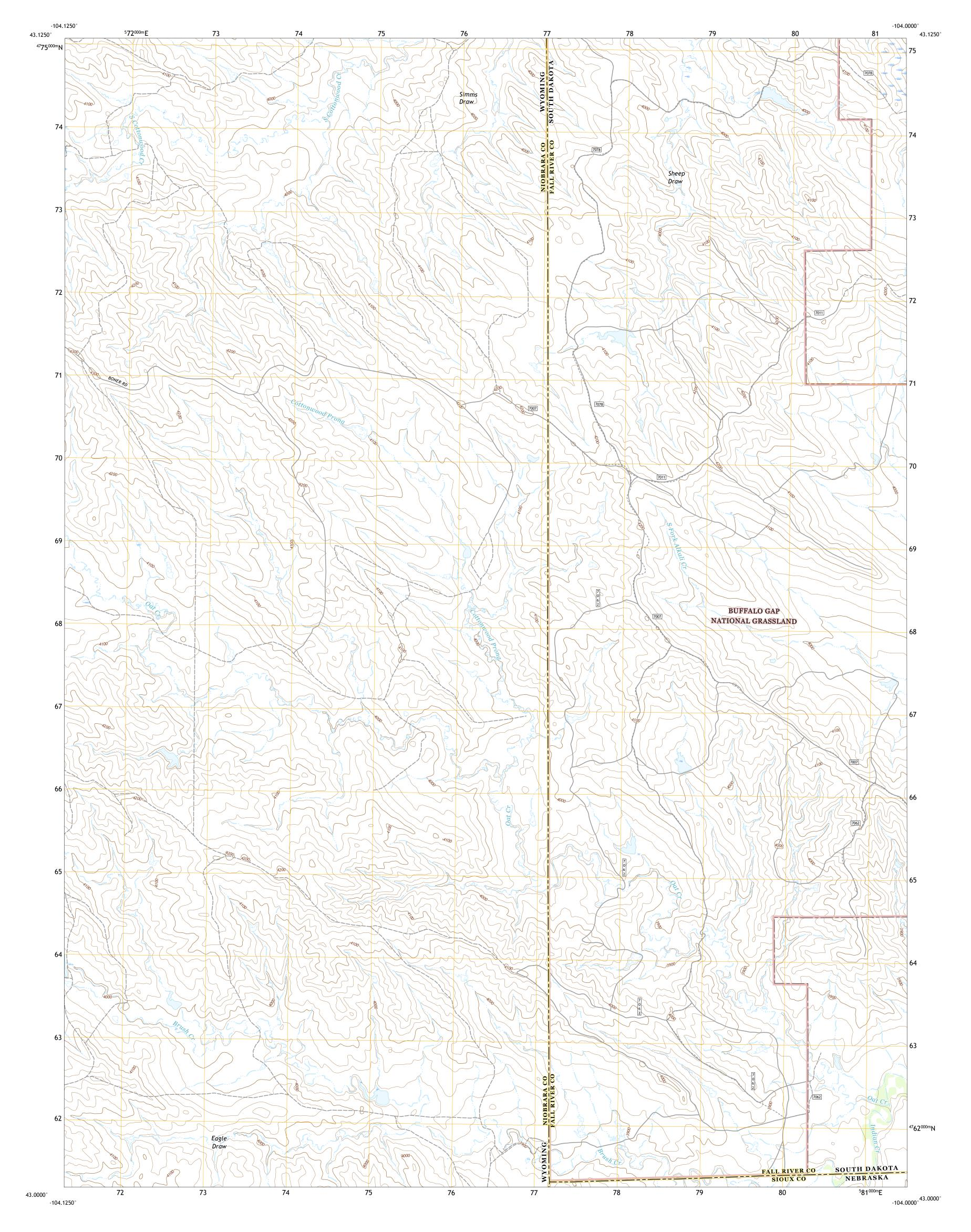




UTS STRATE

OAT CREEK QUADRANGLE WYOMING - SOUTH DAKOTA - NEBRASKA 7.5-MINUTE SERIES



Produced by the United States Geological Survey North American Datum of 1983 (NAD83) World Geodetic System of 1984 (WGS84). Projection and 1 000-meter grid:Universal Transverse Mercator, Zone 13T This map is not a legal document. Boundaries may be generalized for this map scale. Private lands within government reservations may not be shown. Obtain permission before entering private lands.

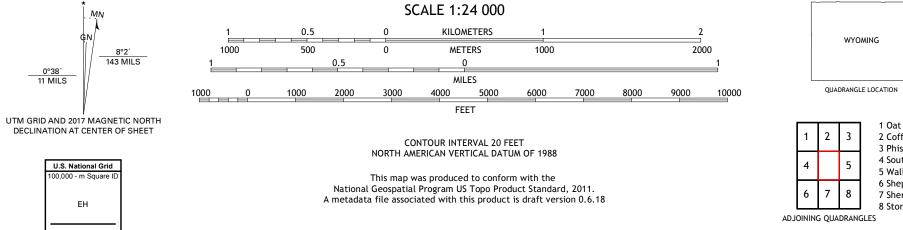
Imagery......NAIP, July 2015 - October 2016 Roads......U.S. Census Bureau, 2017 Roads within US Forest Service Lands.......FSTopo Data with limited Forest Service updates, 2017 Names......GNIS, 1994 - 2017 Hydrography......Sational Hydrography Dataset, 2005 - 2012 Contours.....National Elevation Dataset, 2002 - 2011 Boundaries......Multiple sources; see metadata file 2017 Public Land Survey System.......BLM, 2017 Wetlands......FWS National Wetlands Inventory 1980 - 1982

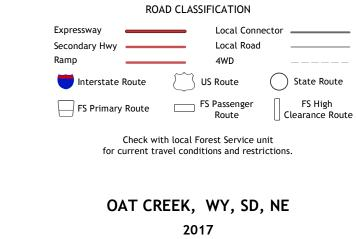
MN K

EH

Grid Zone Designati 13T

\_\_\_\_0°38′\_\_\_\_ 11 MILS





1 Oat Creek NW

2 Coffee Flats

3 Phister Ranch 4 South Oat Creek

5 Wallace Ranch

6 Shepherds Point

7 Sherrill Hills

8 Story

