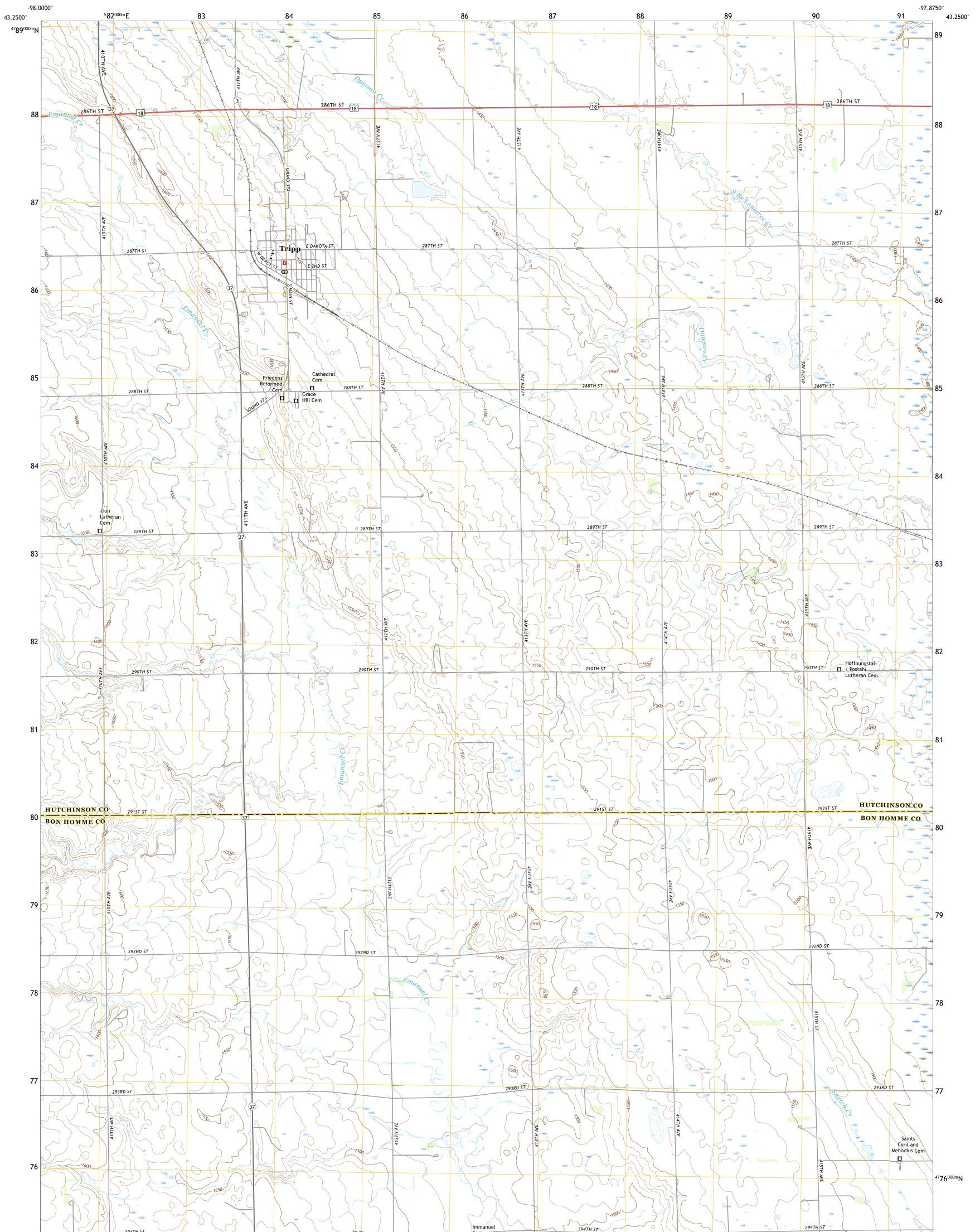
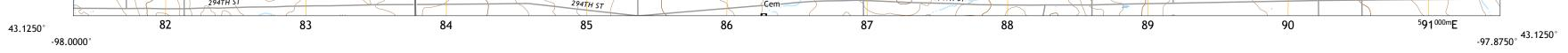


U.S. DEPARTMENT OF THE INTERIOR U.S. GEOLOGICAL SURVEY



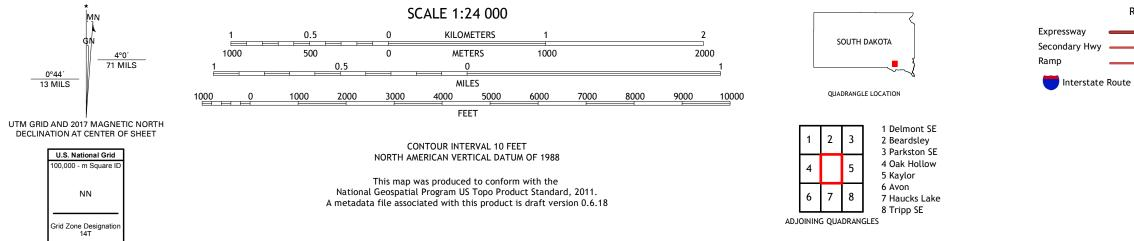
TRIPP QUADRANGLE SOUTH DAKOTA 7.5-MINUTE SERIES





Produced by the United States Geological Survey North American Datum of 1983 (NAD83) World Geodetic System of 1984 (WGS84). Projection and 1 000-meter grid:Universal Transverse Mercator, Zone 14T This map is not a legal document. Boundaries may be generalized for this map scale. Private lands within government reservations may not be shown. Obtain permission before entering private lands.

ImageryNAIP, September 2016 - October 2016RoadsU.S.CensusBureau,2017NamesGNIS, 1980 - 2017HydrographyNational Hydrography Dataset, 2004 - 2016ContoursNational Elevation Dataset, 2007 - 2014BoundariesMultiple sources; see metadata file 2014 - 2016PublicLandSurveySystemBLM, 2017WetlandsInventory1983





TRIPP, SD

2017

