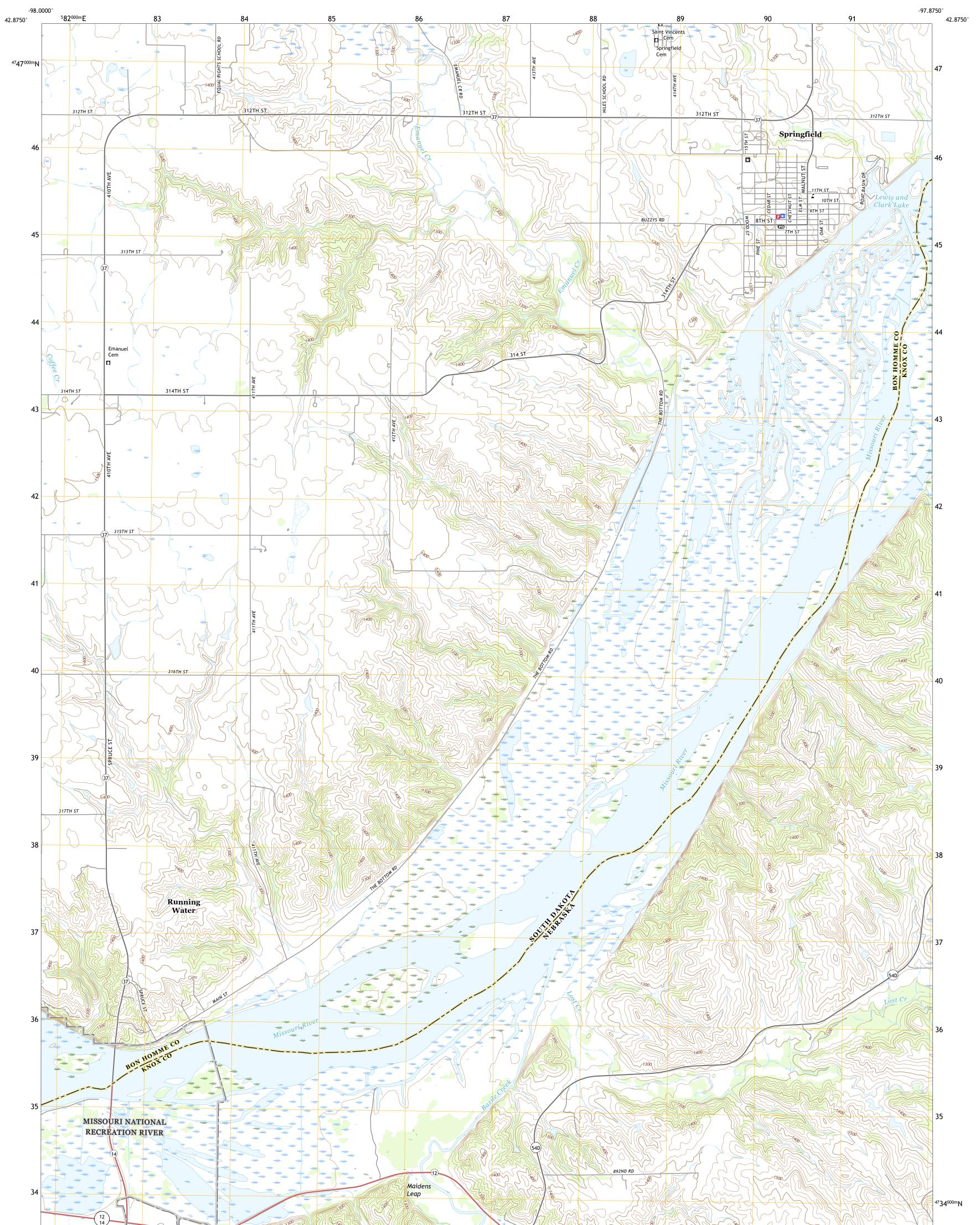
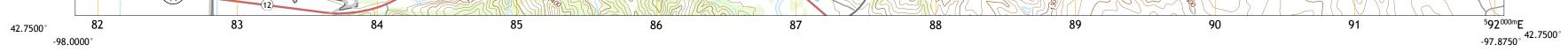


## U.S. DEPARTMENT OF THE INTERIOR U.S. GEOLOGICAL SURVEY



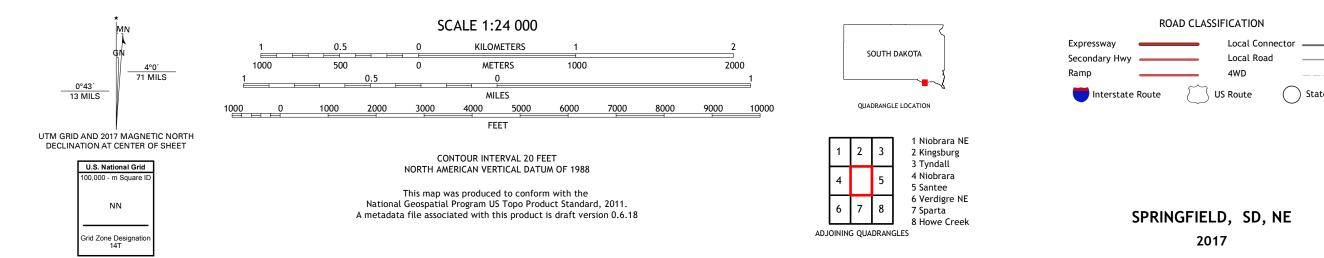
SPRINGFIELD QUADRANGLE SOUTH DAKOTA - NEBRASKA 7.5-MINUTE SERIES





Produced by the United States Geological Survey North American Datum of 1983 (NAD83) World Geodetic System of 1984 (WGS84). Projection and 1 000-meter grid:Universal Transverse Mercator, Zone 14T This map is not a legal document. Boundaries may be generalized for this map scale. Private lands within government reservations may not be shown. Obtain permission before entering private lands.

Imagery......NAIP, August 2016 - October 2016 Roads......U.S. Census Bureau, 2015 - 2017 Names......GNIS, 1979 - 2017 Hydrography......GNIS, 1979 - 2017 Contours.....National Hydrography Dataset, 2004 - 2017 Contours.....National Elevation Dataset, 2002 - 2003 Boundaries.....Multiple sources; see metadata file 2014 - 2016 Public Land Survey System......BLM, 2017 Wetlands......BLM, 2017





State Route