


1:25 000-scale metric topographic map of


Scotchman Lake SOUTH DAKOTA



7.5 X 15 MINUTE QUADRANGLE SHOWING

- Contours and elevations
- in meters
- Highways, roads and other manmade structures
- Water features
- Woodland areas Geographic names





Produced by the United States Geological Survey Control by USGS and NOS/NOAA

Compiled by photogrammetric methods from aerial photographs taken 1974. Field checked 1975


Map edited 1981

Projection and 1000-meter grid, zone 14: Universal Transverse Mercator 10,000-foot grid ticks based on South Dakota coordinate system, south zone. 1927 North American datum
To place on the predicted North American Datum 1983

move the projection lines 6 meters north and 37 meters east as shown by dashed corner ticks

CONTOUR INTERVAL 5 METERS
NATIONAL GEODETIC VERTICAL DATUM OF 1929 CONTROL ELEVATIONS SHOWN TO THE NEAREST 0.1 METER OTHER ELEVATIONS SHOWN TO THE NEAREST METER

THIS MAP COMPLIES WITH NATIONAL MAP ACCURACY STANDARDS



OR RESTON, VIRGINIA 22092

Secondary highway, hard surface
Light-duty road, hard or improved surface
Unimproved road; trail
Route marker: Interstate; U. S.; State
Railroad: standard gage; narrow gage
Bridge; drawbridge
Footbridge; overpass; underpass
Built-up area: only selected landmark buildings shown
House; barn; church; school; large structure
Boundary:
National, with monument
State
County, parish – – – – – – – – – – – – – – – –
Civil township, precinct, district
Incorporated city, village, town
National or State reservation; small park
Land grant with monument; found section corner
U. S. public lands survey: range, township; section
Range, township; section line: location approximate
Fence or field line
Power transmission line, located tower
Dam; dam with lock