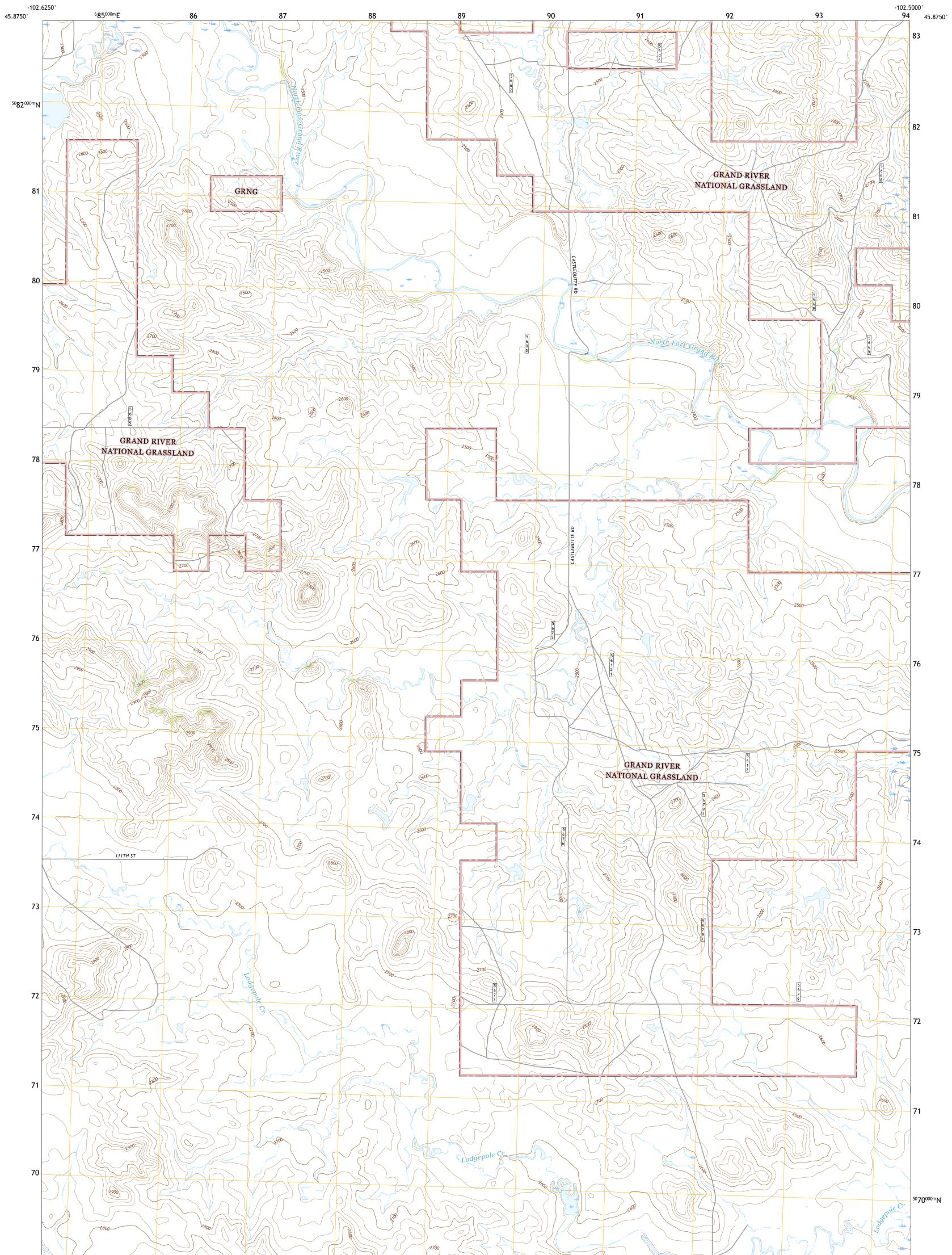


U.S. DEPARTMENT OF THE INTERIOR U.S. GEOLOGICAL SURVEY



UTS STRIKE

LODGEPOLE SE QUADRANGLE SOUTH DAKOTA - PERKINS COUNTY 7.5-MINUTE SERIES







Produced by the United States Geological Survey North American Datum of 1983 (NAD83) World Geodetic System of 1984 (WGS84). Projection and 1 000-meter grid:Universal Transverse Mercator, Zone 13T This map is not a legal document. Boundaries may be generalized for this map scale. Private lands within government reservations may not be shown. Obtain permission before entering private lands.

.....NAIP, September 2016 - October 2016 Imagery.... Roads..... GNIS, Not Available Hydrography......GNIS, Not Available Contours......National Hydrography Dataset, 2004 - 2011 Contours.....National Elevation Dataset, 2012 Boundaries.....Multiple sources; see metadata file 2017 Public Land Survey System.......BLM, 2017 Wetlands......BLM, 2017

_____1°45′ 31 MILS





NSN. 7 6 4 3 0 1 6 3 9 3 3 4 8 NGA REF NO. US GS X 2 4 K 2 6 2 3 7