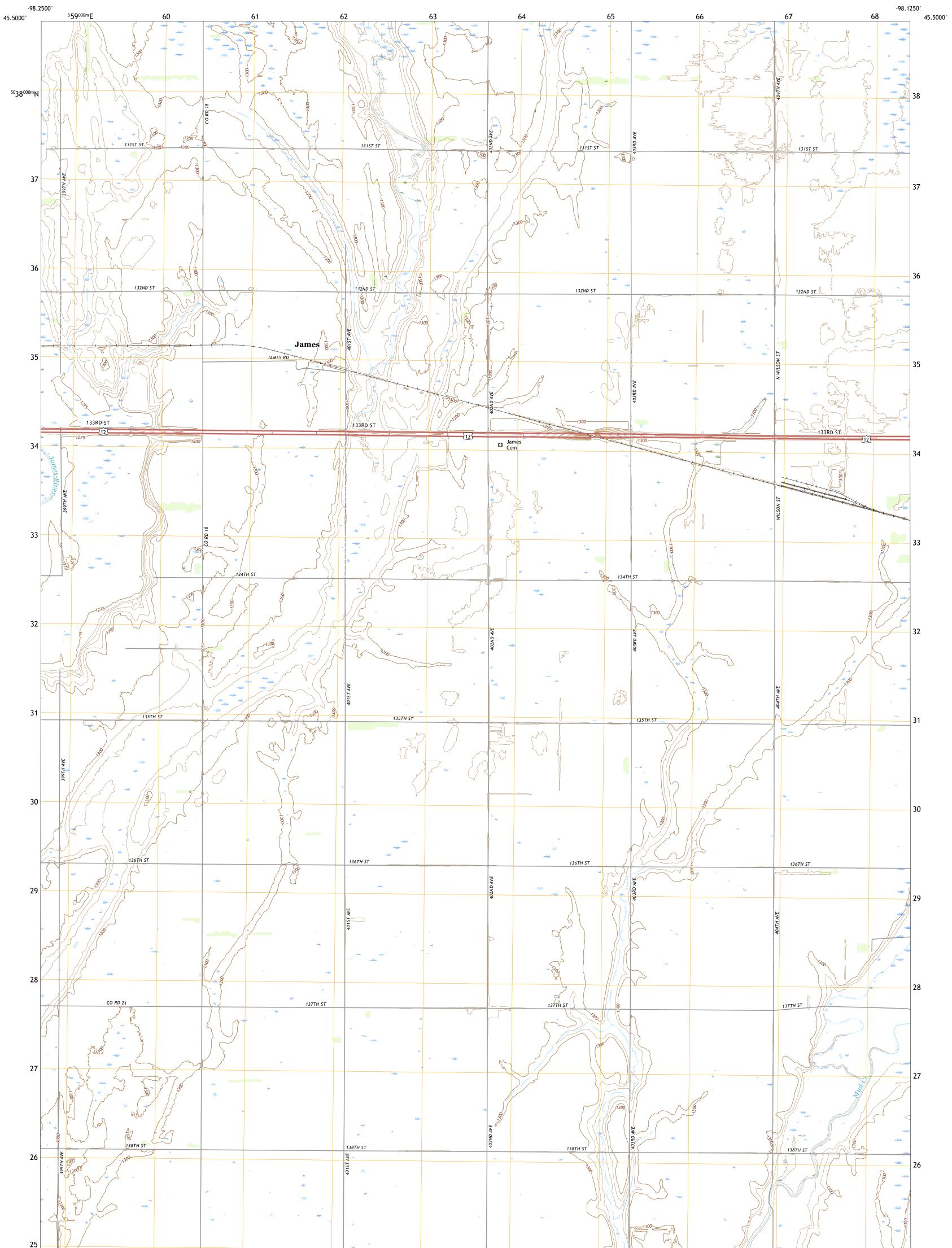

Science for a changing world U.S. DEPARTMENT OF THE INTERIOR

U.S. GEOLOGICAL SURVEY



JAMES QUADRANGLE SOUTH DAKOTA - BROWN COUNTY 7.5-MINUTE SERIES





Produced by the United States Geological Survey North American Datum of 1983 (NAD83) World Geodetic System of 1984 (WGS84). Projection and 1 000-meter grid:Universal Transverse Mercator, Zone 14T This map is not a legal document. Boundaries may be generalized for this map scale. Private lands within government reservations may not be shown. Obtain permission before entering private lands.

Imagery..... Roads..... Names.....NAIP, August 2016 - October 2016 U.S. Census Bureau, 2017GNIS, 1980 - 2016

 Names......GNN, 1980 - 2016

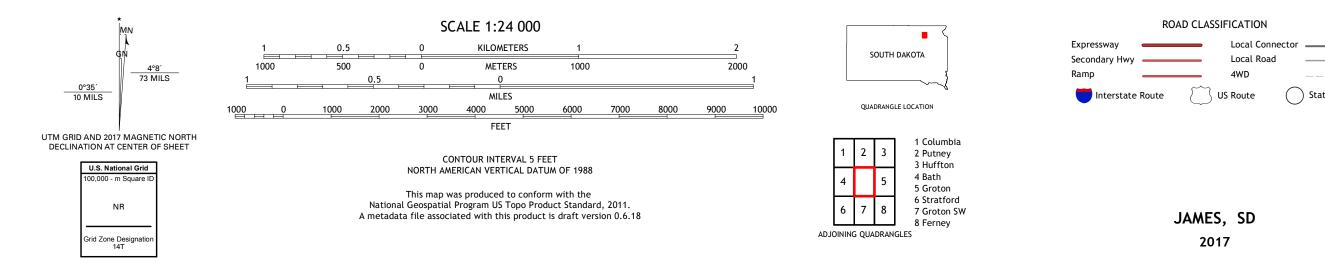
 Hydrography.....National Hydrography Dataset, 2006 - 2017

 Contours.....National Elevation Dataset, 2014

 Boundaries.....Multiple sources; see metadata file 2014 - 2016

 Public Land Survey System......BLM, 2017

 Wetlands.....FWS National Wetlands Inventory 1982



State Route