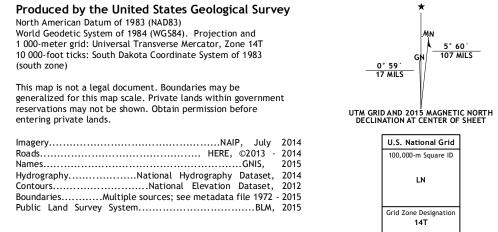
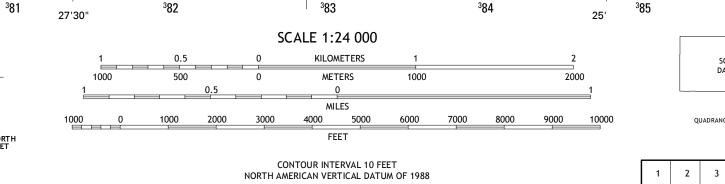


43°07'30" 100°30'



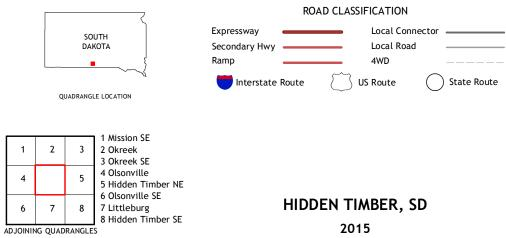
<sup>3</sup>79

1 930 000 FEET 380



This map was produced to conform with the National Geospatial Program US Topo Product Standard, 2011. A metadata file associated with this product is draft version 0.6.18

<sup>3</sup>83



<sup>3</sup>86

<sup>3</sup>87<sup>000m</sup>E

100°22'30"

NSN. 7643016393162