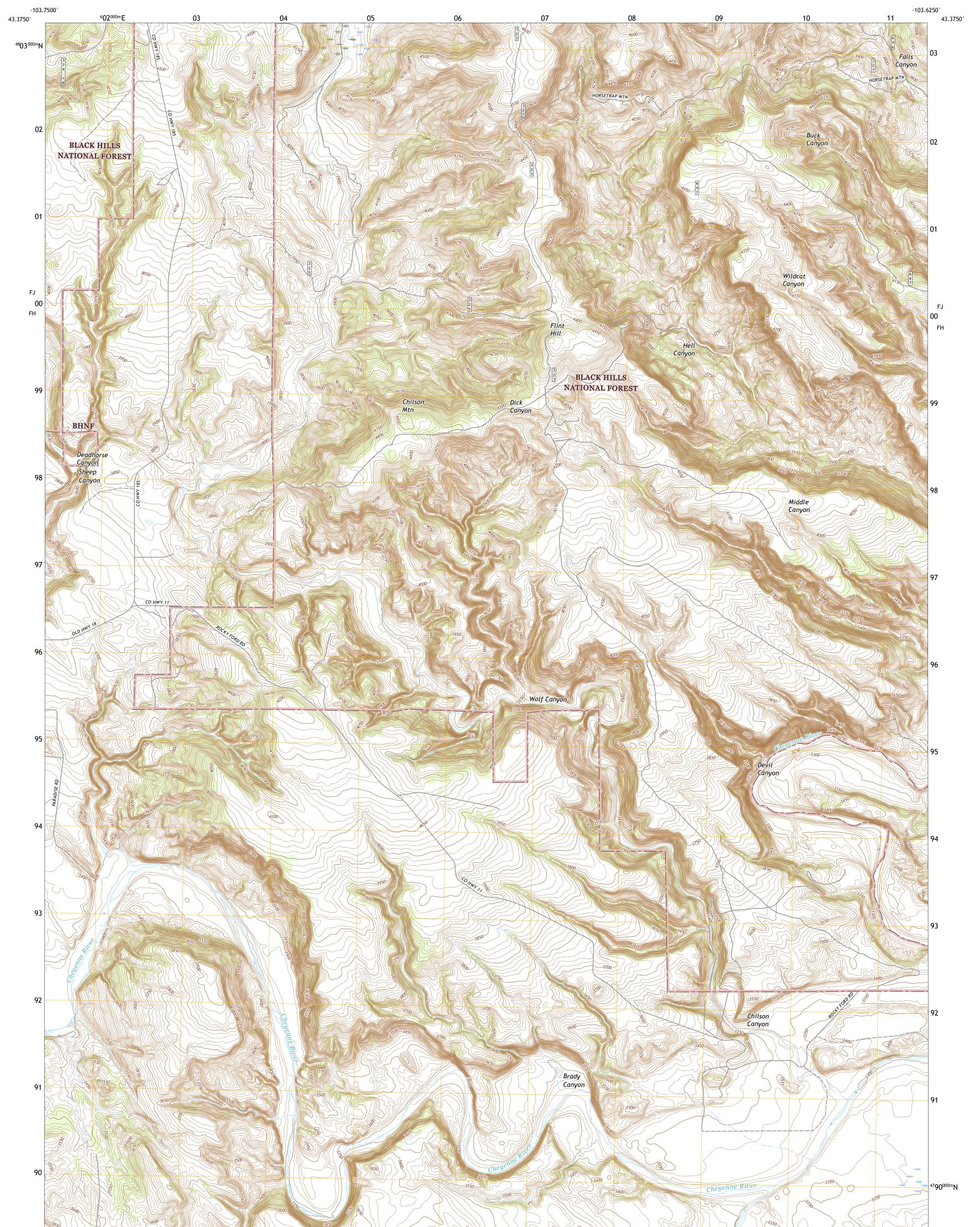




UTS STRIKE

FLINT HILL QUADRANGLE SOUTH DAKOTA - FALL RIVER COUNTY 7.5-MINUTE SERIES




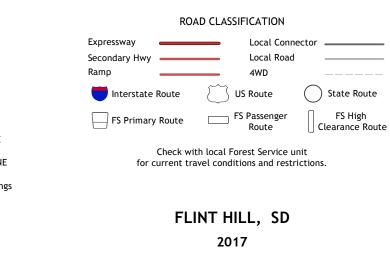


Produced by the United States Geological Survey North American Datum of 1983 (NAD83) World Geodetic System of 1984 (WGS84). Projection and 1 000-meter grid:Universal Transverse Mercator, Zone 13T This map is not a legal document. Boundaries may be generalized for this map scale. Private lands within government reservations may not be shown. Obtain permission before entering private lands.

.....NAIP, September 2016 - October 2016 Imagery.... Roads.....

____0°54′ ____16 MILS





NSN. 7 6 4 3 0 1 6 3 9 3 0 3 1 NGA REF NO. US GS X 2 4 K 1 5 5 8