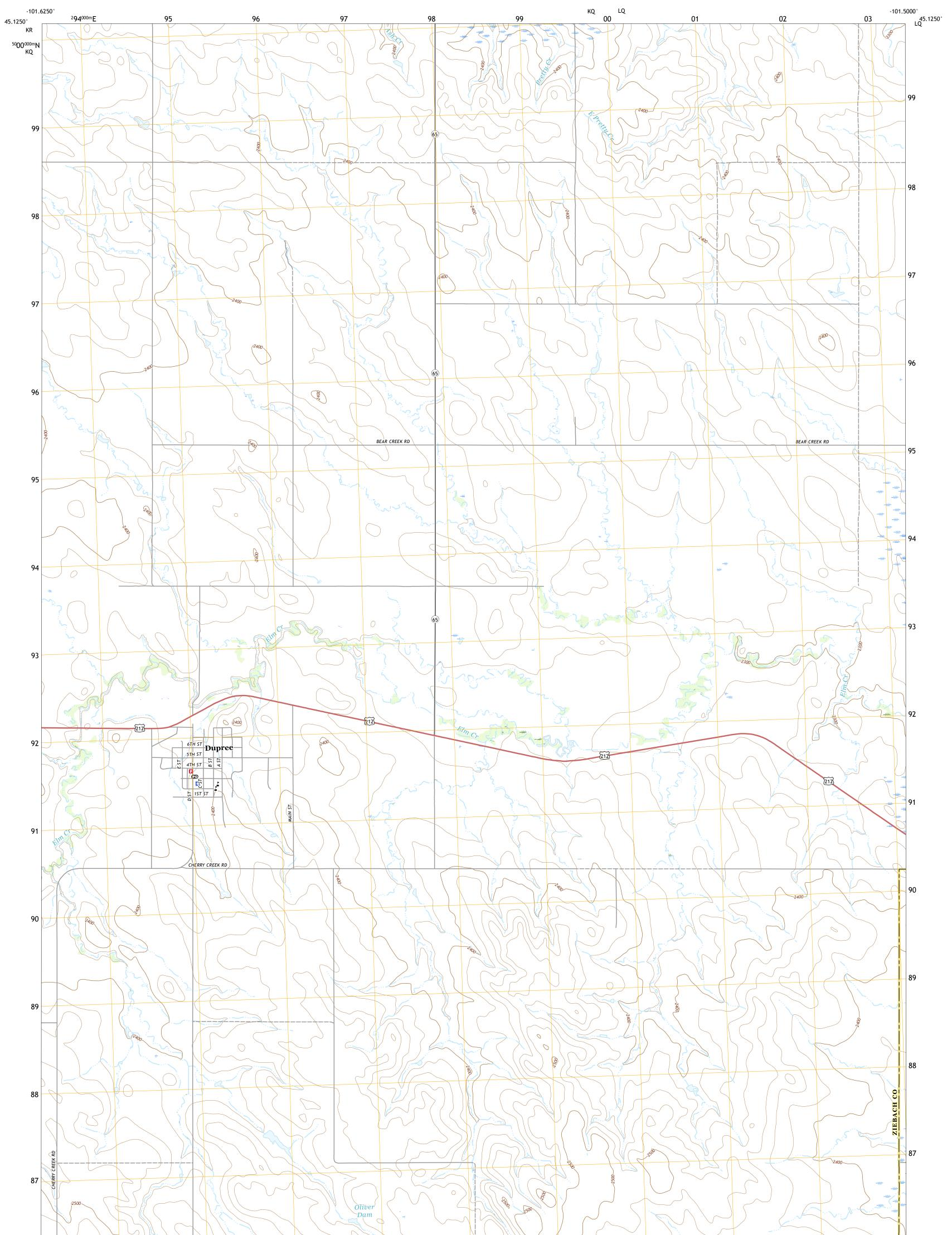



## U.S. DEPARTMENT OF THE INTERIOR U.S. GEOLOGICAL SURVEY



DUPREE QUADRANGLE SOUTH DAKOTA 7.5-MINUTE SERIES





Produced by the United States Geological Survey North American Datum of 1983 (NAD83) World Geodetic System of 1984 (WGS84). Projection and 1 000-meter grid:Universal Transverse Mercator, Zone 14T This map is not a legal document. Boundaries may be generalized for this map scale. Private lands within government reservations may not be shown. Obtain permission before entering private lands.

 Imagery......NAIP, July 2016 - October 2016

 Roads......NaiP, July 2016 - October 2017

 Names.......GNIS, 1995 - 2017

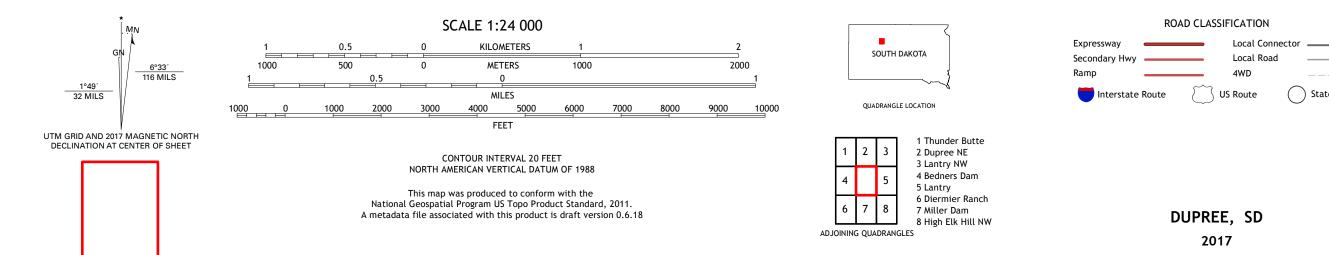
 Hydrography.....National Hydrography Dataset, 2006 - 2016

 Contours.....National Elevation Dataset, 2007 - 2012

 Boundaries.....Multiple sources; see metadata file 2014 - 2016

 Public Land Survey System......BLM, 2017

 Wetlands.....FWS National Wetlands Inventory 1985



## NSN. 7 6 4 3 0 1 6 3 9 2 9 6 3 NGA REF NO. US GS X 2 4 K 1 3 1 0 8

\_\_\_\_

State Route