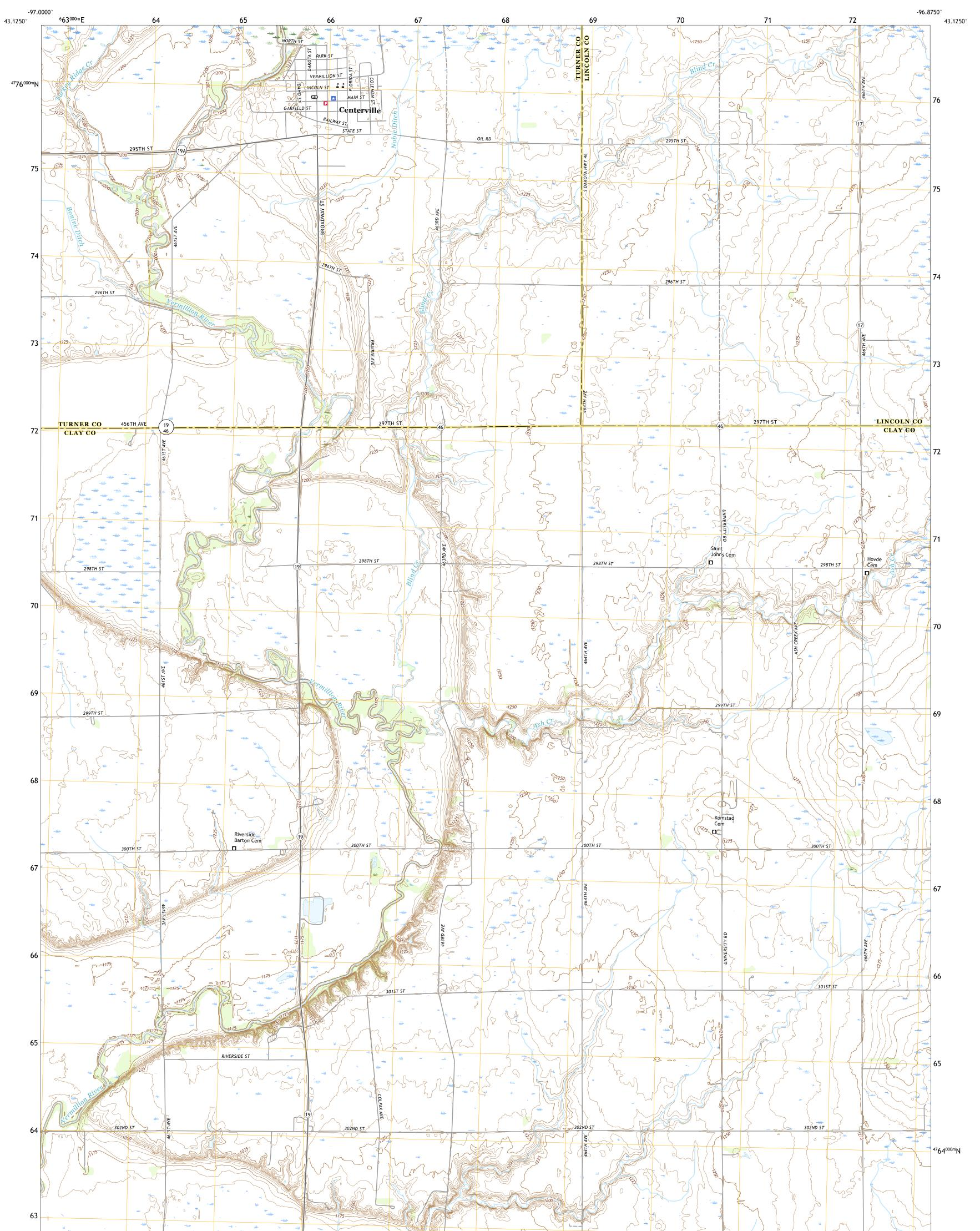
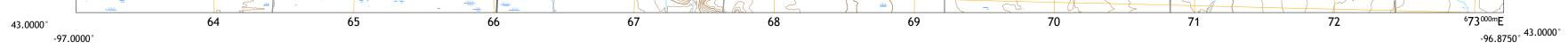


## U.S. DEPARTMENT OF THE INTERIOR U.S. GEOLOGICAL SURVEY



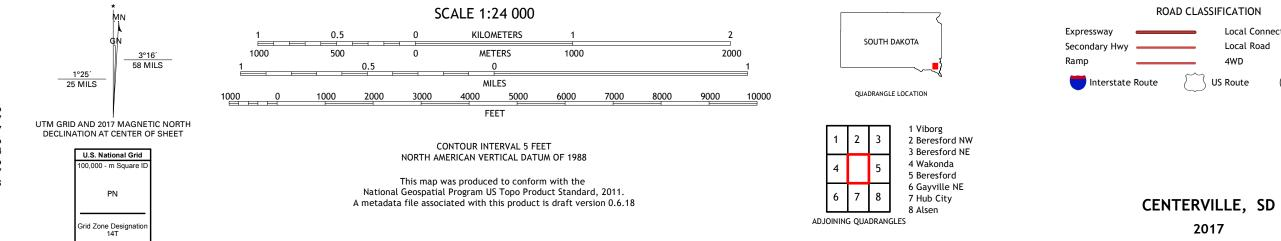
CENTERVILLE QUADRANGLE SOUTH DAKOTA 7.5-MINUTE SERIES





Produced by the United States Geological Survey North American Datum of 1983 (NAD83) World Geodetic System of 1984 (WGS84). Projection and 1 000-meter grid:Universal Transverse Mercator, Zone 14T This map is not a legal document. Boundaries may be generalized for this map scale. Private lands within government reservations may not be shown. Obtain permission before entering private lands.

Imagery.... Roads..... Names..... ..........NAIP, September 2016 - October 2016 U.S. Census Bureau, 2017 ......GNIS, 1980 - 2017 Names.....Nation Hydrography.....Nation Contours..... Boundaries.....Multiple sources; Public Land Survey System...... Wetlands.....FWS Nation .....National Hydrography Dataset, 2004 - 2016 ......National Elevation Dataset, 2014 ......Nultiple sources; see metadata file 2014 - 2016 Survey System......BLM, 2017 Inventory National Wetlands 1983



ROAD CLASSIFICATION Local Connector Local Road \_\_\_\_ 4WD US Route State Route