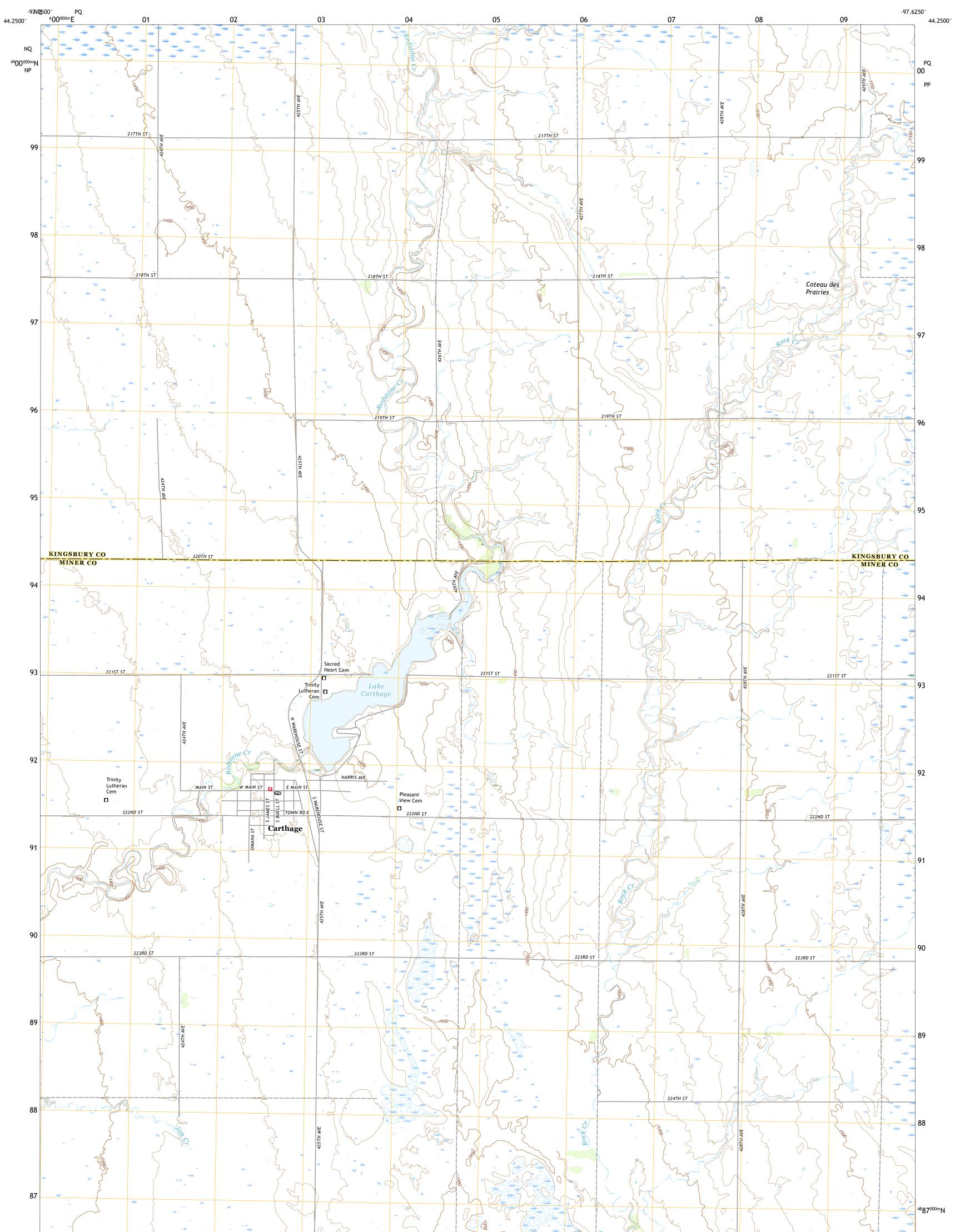
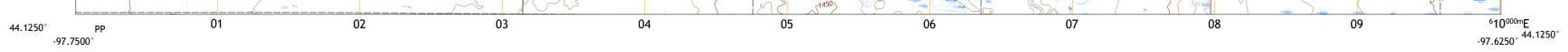


U.S. DEPARTMENT OF THE INTERIOR U.S. GEOLOGICAL SURVEY




CARTHAGE QUADRANGLE SOUTH DAKOTA 7.5-MINUTE SERIES





Produced by the United States Geological Survey North American Datum of 1983 (NAD83) World Geodetic System of 1984 (WGS84). Projection and 1 000-meter grid:Universal Transverse Mercator, Zone 14T This map is not a legal document. Boundaries may be generalized for this map scale. Private lands within government reservations may not be shown. Obtain permission before entering private lands.

Imagery.... Roads..... Names.....NAIP, September 2016 - October 2016 U.S. Census Bureau, 2017GNIS, 1980 - 2017 Names.....Nation Hydrography.....Nation Contours..... Boundaries......Multiple sources; Public Land Survey System...... Wetlands......FWS NatiorNational Hydrography Dataset, 2007National Elevation Dataset, 2014Nultiple sources; see metadata file 2014 - 2016 Survey System.....BLM, 2017 Inventory National Wetlands 1984



ROAD CLASSIFICATION Local Connector ____ Local Road _____ 4WD US Route State Route

2017

NSN. 76430163924K7457 NGA REF NO. US GS X 24 K 7457