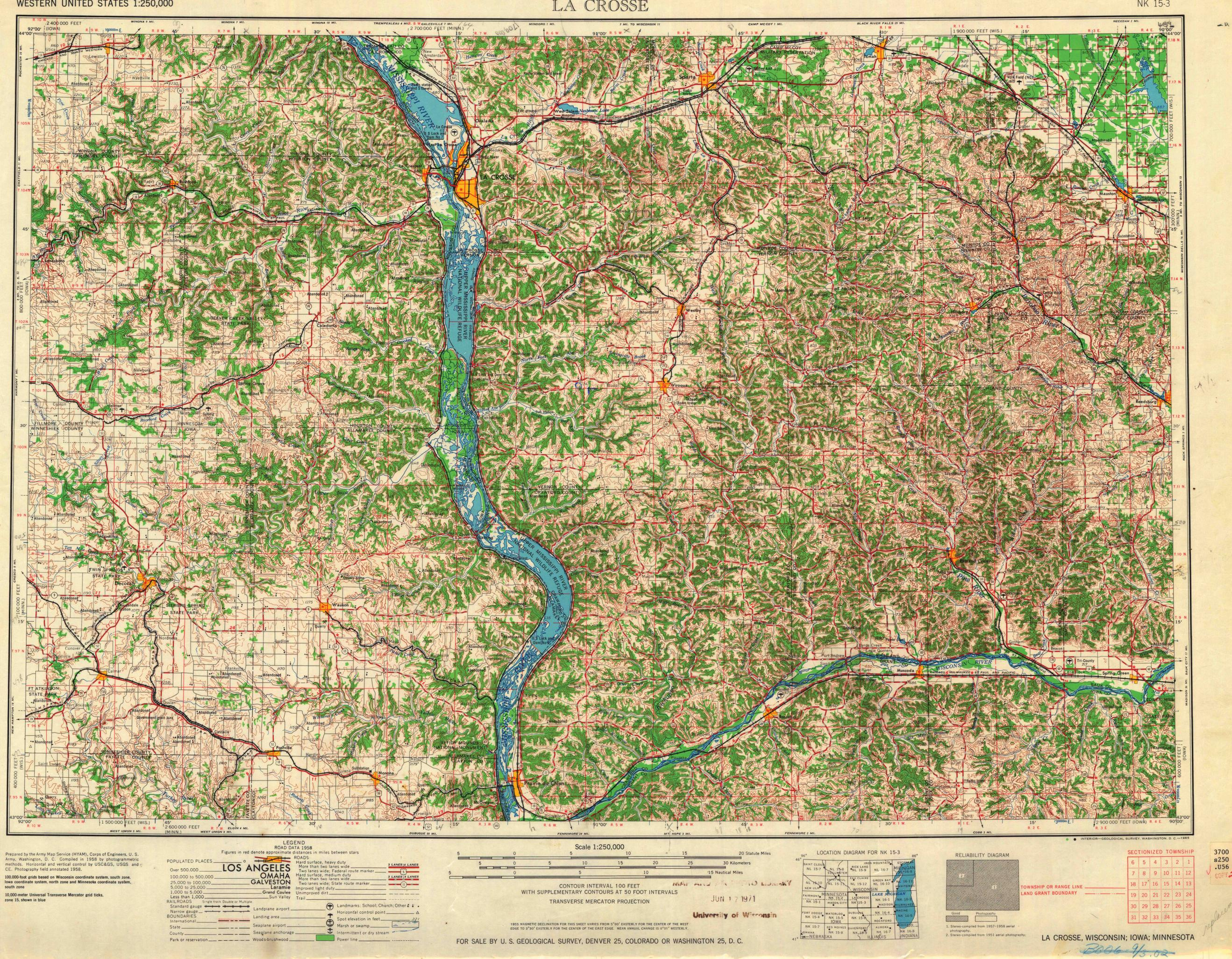


WESTERN UNITED STATES 1:250,000



zone 15, shown in blue

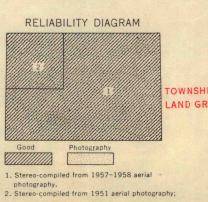
	Figures in	red denote	ROAL
PLACES	100	ANG	
00	103		
500,000			MAH
00,000	1.1	GAL	VESTO
,000			Laram
000	and service	(Grand Cou
.000	and the state		Sun Val
Single track	k Double or M	ultiple	
uge + + + + + + + + + + + + + + + + + + +	+++++ 	Land	plane airpo
S · .		Land	ing area
1.100		Seapl	ane airpor





0		Scale 1:2	50,000 ₁₀		15	20 Statute Miles
0	5	10	15	20	25	30 Kilometers
0		5	Not a State	10	1	15 Nautical Miles
CONTOUR INTERVAL 100 FEET WAR AND THE WITH SUPPLEMENTARY CONTOURS AT 50 FOOT INTERVALS TRANSVERSE MERCATOR PROJECTION JUN 1 7 1971						
					Univ	ersity of Wisconsin

96° LOCATION DIAGRAM FOR NR 15-5							
SAINT CLOUD NL 15-7	NL 1518 STALWATER	IRO RICE LAKE •NL 15-9	NL 16-7	MICHIGAN			
NL 15-10 NEW ULM	NL 15-11	NL 15-12	GREEN BAY NL 16-10	NL 16-11			
FAIRMONT M	INNESOTA NK 15-2 MASON CITY	LA CROSSE	LAKE MIC NK 16-1 MADISON	NK 16-2 MILWAUKEE			
FORT DODGE NK 15-4	WATERLOO NK 15-5 IOWA	DUBUQUE	NK 16-4	NK 16-5			
NK 15-7	NK 15-8	DAVENPORT	AURORA NK 16-7 LINOIS	NK 16-8			



s250 .U56 OPY 2

NK 15-3