

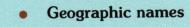
Grantsburg WISCONSIN-MINNESOTA


1:100 000-scale planimetric map



30 X 60 MINUTE QUADRANGLE SHOWING

- Elevations in meters
- Highways, roads and other manmade structures
- Water features
- Woodland areas

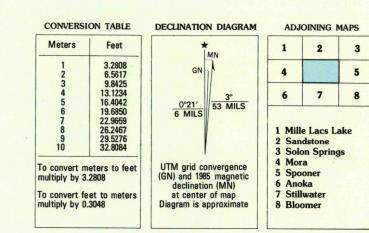




Produced by the United States Geological Survey Compiled from USGS 1:24 000-scale topographic maps dated 1982-1983. Map edited 1985 Projection and 10 000-meter grid, zone 15, Universal Transverse Mercator 25 000-foot grid ticks based on Wisconsin coordinate system, north and central zones and Minnesota coordinate system, central zone 1927 North American Datum

To place on the predicted North American Datum 1983, move the projection lines 8 meters north and 15 meters east There may be private inholdings within the boundaries of the National or State reservations shown on this map

NATIONAL GEODETIC VERTICAL DATUM OF 1929 ELEVATIONS SHOWN TO THE NEAREST METER



FOR SALE BY U.S. GEOLOGICAL SURVEY RESTON, VIRGINIA 22092

lopographic Map	Symbols
imary highway, hard surface	
condary highway, hard surface	
ht duty road, principal street, hard or improved surface	
her road or street; trail	
ute marker: Interstate; U.S.; State	\bigcap \bigcap \bigcap \bigcap
ilroad: standard gage; narrow gage	
idge; overpass; underpass	
nnel: road; railroad	
ilt up area; locality; elevation	• 155
port; landing field; landing strip	
tional boundary	
ate boundary	
unty boundary	
itional or State reservation boundary	
nd grant boundary	
S. public lands survey: range, township; section	<u> </u>
nge, township; section line: protracted	
wer transmission line; pipeline	
m; dam with lock	
metery; building	
indmill; water well; spring	ž 0 ~
ne shaft; adit or cave; mine, quarry; gravel pit	2 ≻
mpground; picnic area; U.S. location monument	Y *
ins; cliff dwelling	
storted surface: strip mine, lava; sand	******
ntours: index; intermediate; supplementary	///
thymetric contours: index; intermediate	-
ream, lake: perennial; intermittent	
pids, large and small; falls, large and small	D+ D+
ea to be submerged; marsh, swamp	IL Mr
	Annual Section (Section Control Contro