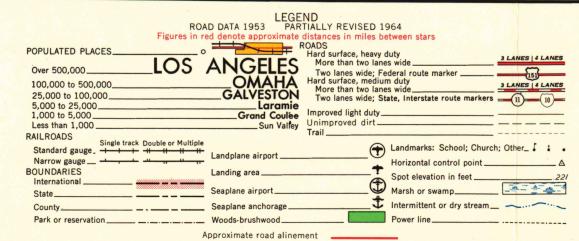
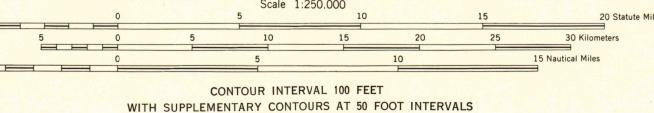


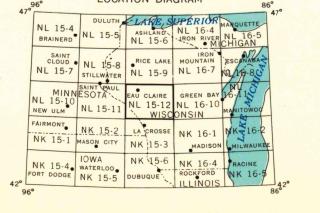
100,000-foot grids based on Wisconsin coordinate system, central and south zones and Minnesota coordinate system, south zone. $10,000\,\mathrm{meter}$ Universal Transverse Mercator grid ticks, zone 15, shown in blue.

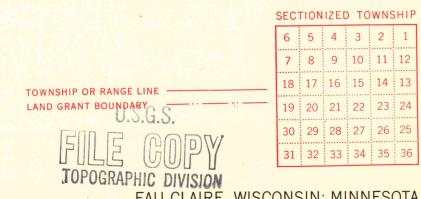




1960 MAGNETIC DECLINATION FOR THIS SHEET VARIES FROM 04°30' EASTERLY FOR THE CENTER OF THE WEST EDGE TO 03°00' EASTERLY FOR THE CENTER OF THE EAST EDGE. MEAN ANNUAL CHANGE IS 0°01' WESTERLY. FOR SALE BY U.S. GEOLOGICAL SURVEY, DENVER, COLORADO 80225, OR WASHINGTON, D.C. 20242

TRANSVERSE MERCATOR PROJECTION





USGS

Historical File Topographic Division EAU CLAIRE, WISCONSIN; MINNESOTA 1953 LIMITED REVISION 1964

SEP 2 1 1965

5605