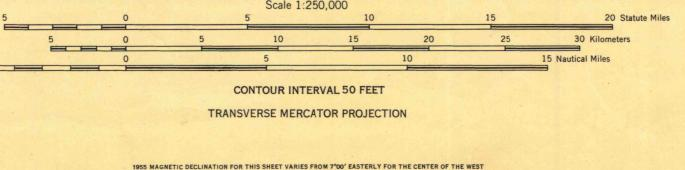


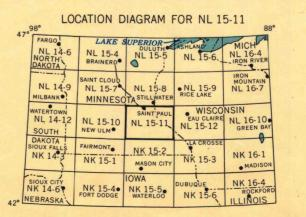
Prepared by the Army Map Service (LKBPM), Corps of Engineers, U. S. Army, Washington, D. C. Compiled in 1956 by photogrammetric methods. Aerial photography 1953. Horizontal and vertical control by USC&GS, USGS and CE. 100,000-foot grids based on Minnesota coordinate system, south zone and

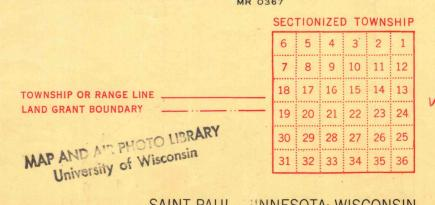
10,000-meter Universal Transverse Mercator grid ticks, zone 15, shown in blue





FOR SALE BY U. S. GEOLOGICAL SURVEY, DENVER 25, COLORADO OR WASHINGTON 25, D. C.





SAINT PAUL, MINNESOTA; WISCONSIN

3700

s250 .U56