



5° 22 ´ 95 MILS


0° 34′ 10 MILS

U.S. National Grid

100,000-m Square ID

EP

Grid Zone Designation 16T




43°37'30"

86°15'

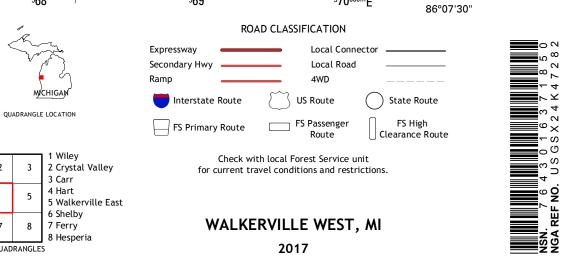
This map is not a legal document. Boundaries may be generalized for this map scale. Private lands within government reservations may not be shown. Obtain permission before entering private lands. Imagery......NAIP, October 2014 Roads......U.S. Census Bureau, 2015 - 2016 Roads within US Forest Service Lands......FSTopo Data with limited Forest Service updates, 2012 - 2016 Names....GNIS, 2016

Hydrography......National Hydrography Dataset, 2014 Contours.....National Elevation Dataset, 2006 Boundaries......Multiple sources; see metadata file 1972 - 2016

Public Land Survey System......BLM, 2016 Wetlands......FWS National Wetlands Inventory 1977 - 2014



This map was produced to conform with the National Geospatial Program US Topo Product Standard, 2011. A metadata file associated with this product is draft version 0.6.19



570000mE

569

568

2 3

7 8

ADJOINING QUADRANGLES

5

10'

43°37'30"

ัณ