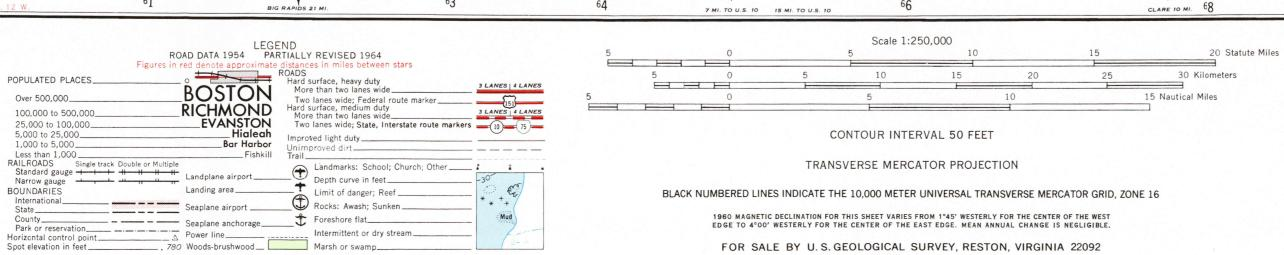
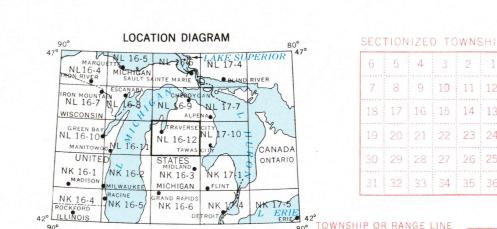


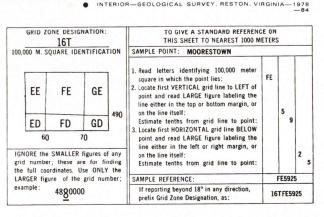
Prepared by the Army Map Service (BEGE), Corps of Engineers, U.S. Army, Washington, D.C. Compiled in 1955 by photogrammetric methods and from U.S. Lake Survey Charts 705 and 706, 1953 (reliability good). Horizontal and vertical control by USGS, USC&GS and USCE. Aerial photography 1953. Photography field annotated 1954. Limited revision by U.S. Geological Survey 1964

100,000-foot grid based on Michigan coordinate system, central zone There may be private inholdings within the boundaries of the National or State reservations shown on this map





LAND GRANT BOUNDARY



TRAVERSE CITY, MICHIGAN LIMITED REVISION 1964