

44°22'30" 19 750 000 FEET 731 737 <sup>7</sup>38<sup>000m</sup>E 732 734 736 84°07'30" 2'30" 5'

Produced by the United States Geological Survey North American Datum of 1983 (NAD83) World Geodetic System of 1984 (WGS84). Projection and 1 000-meter grid: Universal Transverse Mercator, Zone 16T 10 000-foot ticks: Michigan Coordinate System of 1983 (central zone)

7° 14′ 128 MILS

U.S. National Grid


100,000-m Square ID

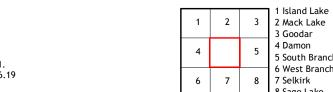
GQ

Grid Zone Designatio

This map is not a legal document. Boundaries may be generalized for this map scale. Private lands within government reservations may not be shown. Obtain permission before entering private lands.

ImageryNAIP, November	2014
Roads U.S. Census Bureau, 2015 - 2	2016
Roads within US Forest Service LandsFSTopo	Data
with limited Forest Service updates, 2012 - 2	2016
NamesGNIS, 1	2016
HydrographyNational Hydrography Dataset, 2	2014
ContoursNational Elevation Dataset,	2004
Boundaries	2016
Public Land Survey SystemBLM, 2	2016
WetlandsFWS National Wetlands Inventory 1977 - 2	2014





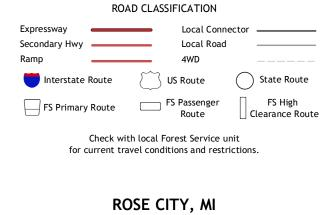
CHIGAN

5 South Branch

6 West Branch

8 Sage Lake

ADJOINING QUADRANGLES



2017

NSN. 7643016371630

84°00'