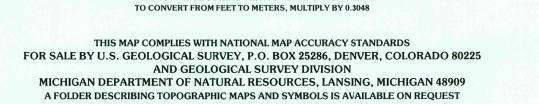



North American Datum of 1927 (NAD 27). Projection and 70 10 000-foot ticks: Michigan coordinate system, south zone 1° 34' 124 MILS (Lambert conformal conic) 28 MILS 1000-meter Universal Transverse Mercator grid, zone 17 North American Datum of 1983 (NAD.83) is shown by dashed corner ticks. The values of the shift between NAD 27 and NAD 83 for 7.5-minute intersections are obtainable from National Geodetic Survey NADCON software There may be private inholdings within the boundaries of the National or State reservations shown on this map Information shown in purple may not meet USGS content standards 20% OTAL RECOVERED FIBER and may conflict with previously mapped contours



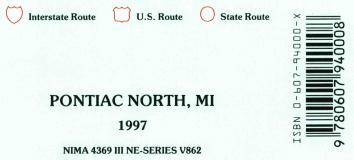
FEET

CONTOUR INTERVAL 10 FEET NATIONAL GEODETIC VERTICAL DATUM OF 1929

1000



QUADRANGLE LOCATION



1997