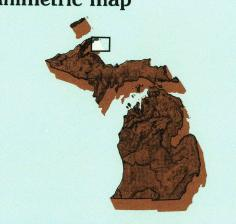


Copper Harbor MICHIGAN

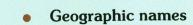
47087-A1-PL-100


1:100 000-scale planimetric map



30 X 60 MINUTE QUADRANGLE SHOWING

- Elevations in meters
- Highways, roads and other manmade structures
- Water features
- Woodland areas





Produced by the United States Geological Survey Compiled from USGS 1:24 000-scale topographic maps dated 1948-1975. Planimetry revised from aerial photographs taken 1983 and other source data. Revised information not field checked. Map edited 1985

Projection and 10 000-meter grid, zone 16, Universal Transverse Mercator 25 000-foot grid ticks based on Michigan coordinate system, north zone 1927 North American Datum To place on the predicted North American Datum 1983, move the projection lines 6 meters north and 6 meters east

There may be private inholdings within the boundaries of

the National or State reservations shown on this map

NATIONAL GEODETIC VERTICAL DATUM OF 1929 ELEVATIONS SHOWN TO THE NEAREST METER

THIS MAP COMPLIES WITH NATIONAL MAP ACCURACY STANDARDS

Meters	Feet	*	1	2	:
1	3.2808	MN			
2	6.5617	1 GN	4		
3	9.8425				
4	13.1234	0440	6	7	1
5 6	16.4042	2½° 44 MII S 0°22′			
6	19.6850	44 MILS 0°22′ 7 MILS			
7	22.9659	/ MILS			
8	26.2467		1 Sisl	ciwit Bay	,
9	29.5276		2		
10	32.8084		3		
To convert meters to feet multiply by 3.2808		UTM grid convergence (GN) and 1985 magnetic	tic 5		
		declination (MN) 6 L'Anse			
To convert feet to meters		at center of map	7 Marquette		
multiply by 0.3048		Diagram is approximate	8 Au Sable Point		

FOR SALE BY U.S. GEOLOGICAL SURVEY RESTON, VIRGINIA 22092

Topographic Map Symbols

highway, hard surface	
ary highway, hard surface	
uty road, principal street, hard or improved surface	
oad or street; trail	AND ADDRESS OF THE PARTY AND ADDRESS OF THE PARTY A
narker: Interstate; U.S.; State	
1: standard gage; narrow gage	
overpass; underpass	
road; railroad	
area; locality; elevation	• 155
landing field; landing strip	
l boundary	
oundary	
boundary	
l or State reservation boundary	
ant boundary	
blic lands survey: range, township; section	AND ADDRESS OF THE PARTY OF THE
township; section line: protracted	
transmission line; pipeline	
am with lock	
ry; building	
ill; water well; spring	₫ 0 0~
haft; adit or cave; mine, quarry; gravel pit	z ≻
ound; picnic area; U.S. location monument	ĭ *
cliff dwelling	
ed surface: strip mine, lava; sand	\$W\$\$\$\$
rs: index; intermediate; supplementary	///
etric contours: index; intermediate	
, lake: perennial; intermittent	
large and small: falls, large and small	20 H

A pamphlet describing topographic maps is available on request