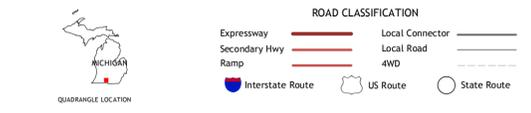
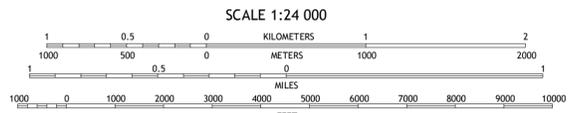



Produced by the United States Geological Survey North American Datum of 1983 (NAD83) World Geodetic System of 1984 (WGS84) Projection and 1 000-meter grid: Universal Transverse Mercator, Zone 16T 10 000-foot ticks: Michigan Coordinate System of 1983 (south zone)



ADJOINING QUADRANGLES

1	2	3
4	5	6
7	8	

1 East Leroy
2 Ellis Corners
3 Lyon Lake
4 Union City
5 Tekonsha
6 Bronson North
7 Coldwater West
8 Coldwater East

BURLINGTON, MI 2014

