

Alma **MICHIGAN**

SHOWING

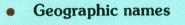
1:100 000-scale metric topographic map




43084-A1-TM-100

30 X 60 MINUTE QUADRANGLE

- Contours and elevations
- in meters
- Highways, roads and other manmade structures
- Water features
- Woodland areas

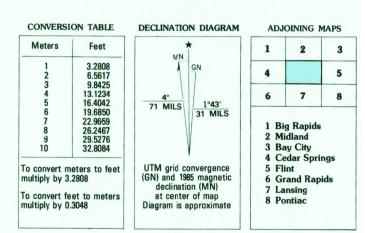




Produced by the United States Geological Survey Compiled from USGS 1:24 000-scale topographic maps dated 1965-1975. Planimetry revised from aerial photographs taken 1981 and other source data. Revised information not field checked. Map edited 1985 Projection and 10 000-meter grid, zone 16, Universal Transverse Mercator 25 000-foot grid ticks based on Michigan coordinate system, south zone 1927 North American Datum To place on the predicted North American Datum 1983, move the projection lines 1 meter north and 2 meters west There may be private inholdings within the boundaries of

Map photoinspected using 1986 and 1988 photographs No major culture or drainage changes found CONTOUR INTERVAL 10 METERS NATIONAL GEODETIC VERTICAL DATUM OF 1929 ELEVATIONS SHOWN TO THE NEAREST METER

THIS MAP COMPLIES WITH NATIONAL MAP ACCURACY STANDARDS



FOR SALE BY U.S. GEOLOGICAL SURVEY DENVER, COLORADO 80225, OR RESTON, VIRGINIA 22092

Topographic Map Symbols

Primary highway, hard surface..... Light duty road, principal street, hard or improved surface Other road or street; trail..... Route marker: Interstate; U.S.; State Railroad: standard gage; narrow gage...... Bridge; overpass; underpass..... .. 155 Built up area; locality; elevation ---County boundary...... National or State reservation boundary... Land grant boundary..... Cemetery; building...... Windmill; water well; spring.... Mine shaft; adit or cave; mine, quarry; gravel pit..... Campground; picnic area; U.S. location monument Ruins; cliff dwelling..... Distorted surface: strip mine, lava; sand Rapids, large and small; falls, large and small..... Area to be submerged; marsh, swamp......

A pamphlet describing topographic maps is available on request MAP ARCHIVE JUL 3 0 1991