




methods and from U. S. Lake Survey chart No. 75, 1954. Aerial photographs taken 1952. Field checked 1953. Revised by the U. S. Geological Survey from aerial photographs taken 1978 and 1979 and other sources data. Revised information not field checked. Map edited 1983

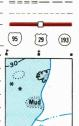
Transverse Mercator Projection. 100,000-meter Universal Transverse Mercator grid, zone 16. 100,000-foct grid ticks based on Indiana coordinate system, west zone; Illinois coordinate system, east zone, and Michigan coordinate system, south zone. 1927 North American Datum. To place on the predicted North American Datum 1983, move the projection lines 1 meter north and 3 meters east Location of geodetic control established by government agencies is

shown on corresponding 1:250,000-scale Geodetic Control Diagram There may be private inholdings within boundaries of the National or State reservations shown on this map



ROADS Primary, all-weather, hard surface BOSTON RICHMOND EVANSTON Higlech Fishkill Route markers: Interstate, U.S., State

Landmarks: School; Church; Other ____ i i Depth curve in feet ____ Limit of danger; Reef _____ _ Rocks: Awash____ Intermittent or dry stream



<u>e – –</u>

CHICAGO

CONTOUR INTERVAL 50 FEET 1983 MAGNETIC DECLINATION FROM TRUE NORTH VARIES FROM 0° FOR THE CENTER OF THE WEST EDGE TO $2^{1\!/_2}$ (40 MILS) WESTERLY FOR THE CENTER OF THE EAST EDGE FOR SALE BY U.S. GEOLOGICAL SURVEY, RESTON, VIRGINIA 22092

10 Nautical Miles


_

	LUUP	TION DIAG		
44°92°				82°
	KE MICHI	GAN	LAKE HUR	N
ALL CROST NK 15-3 MINNESOTA	NK 16-1	NK 16-2 MILWAUKEE	miqland ● NK 16-3	NK 17-1
DUBUQUE W	SCONSIN	RACINE	GRAND CA	NADA >>
NK 15.6 IOWA	NK 16-4 ROCKFO	NK 16-5	NK 16-6	NK 17-4
DAVENPORT /	AURORA	CHICAGO	LAKE	ERIE
NK 15-9	NK 16-7 NITED	NK 16-8 STATES	NK 16-9 • FT WAY	NK 17-7
BURL	NGTON	IND	DIANA	OHIO
NK 15-12	• PEORIA NK 16-10 ILLINOIS	NK 16-11	NK 16-12	NK 17-10
QUINCY	ILLINOIS	INDIANAPOLIS		COLUMBUS
NJ 15-3	DECATUR NJ 16-1 SSOURI	NJ 16-2	NJ 16-3	NJ 17-1 KENTUCKY
92°		<u> </u>		82

SECTIONIZED TOWNSHIP							
6	5	4	3	2	1		
7	8	9	10	11	12		
18	17	16	15	14	13		
19	20	21	22	23	24		
30	29	28	27	26	25		
31	32	33	34	35	36		

TOWNSHIP OR RANGE LINE _____ LAND GRANT BOUNDARY







CHICAGO, ILL.; IND.; MICH. 1953 REVISED 1983